

**GINAN** 



# (Analysis Centre Software)

**Project Overview** 

Rupert Brown Product Development Manager September 2022





Geoscience and Positioning Australia, The Context of the Ginan Project, The Aims of the Ginan Project, Ginan Theory, Using Ginan, Users and Use Cases, Precise positioning enables ... Ginan Project, Ginan Engagement.



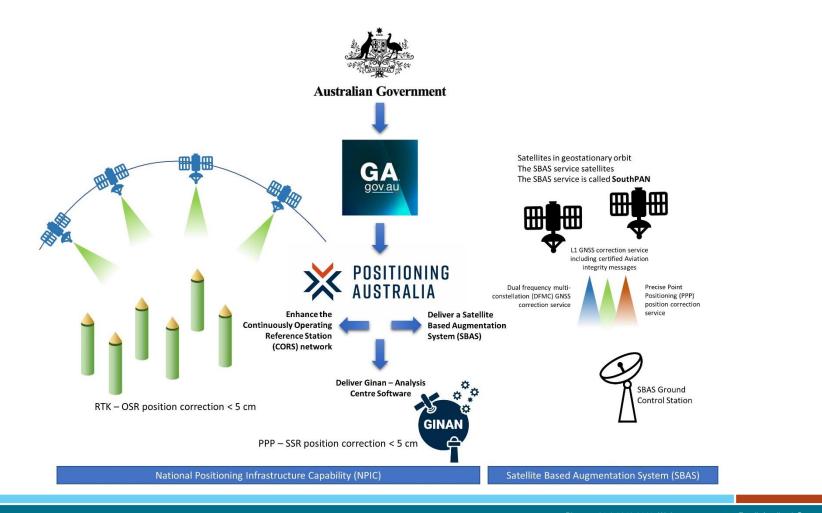
## **Geoscience and Positioning Australia**

Geoscience Australia (GA) is Australia's pre-eminent public sector geoscience organisation.

GA applies science and technology to describe and understand the Earth for the benefit of Australia.

The Australian Government is making a significant investment in the Positioning Australia program through GA. The program contains three major projects:

- The commercial procurement and operation of a Satellite Based Augmentation System (SBAS) called SouthPAN.
- The enhancement of the National Positioning Infrastructure Capability (NPIC) which will see upgrades to and an expansion of the GNSS Continuously Operating Reference Station (CORS) network.
- Ginan, an open source Precise Point Positioning (PPP) toolkit.



GEOSCIENCE AUSTRALIA © Commonwealth of Australia (Geoscience Australia) 2019

#### The Context of the Ginan Project

The Australian Government, through Geoscience Australia, is funding the design, development and operational service of a Global Navigation Satellite System (GNSS) position correction system - the Ginan service and toolkit.

The application of the Ginan correction service by a GNSS device has the potential to increase positioning accuracy from meters to centimetres across Australia.

The suite of software systems (the Ginan toolkit) that create the service contain correction models and algorithms, and is available under an open source licence through GitHub: https://geoscienceaustralia.github.io/ginan/ https://github.com/GeoscienceAustralia/ginan

Ginan will give individuals and organisations no-cost access to the Ginan software and service as a public good.

## The Aims of the Ginan Project

To provide a comprehensive GNSS analysis toolkit capable of producing correction messages that allow users with compatible GNSS receivers and an internet connection to get to a position accuracy of a few centimetres across Australia.

Encourage the development of innovative position dependent technology and services that will be of economic benefit to Australia – to grow the market for original equipment manufacturers (OEMs), technology integrators, service providers, the science community and end users, and realise the full benefits of GNSS.

Enhance Geoscience Australia's internal expertise in multi-GNSS so that the organisation can continue to provide expert advice on GNSS system performance to domestic and international GNSS users.

Help Geoscience Australia create the next generation of geodetic datums, keep track of multi-GNSS performance over Australia, and produce the positioning products so that Geoscience Australia can realise the full benefit of the navigation systems that operate in our region.

Provide a state-of-art GNSS analysis toolkit to our universities and research organisations to enable Australia to lead the development of geospatial technology.

## **Ginan Theory**

Working out where you are on the Earth using navigation satellites relies on two things:

- · Knowing exactly where those satellites are, and
- Knowing exactly how far away you are from each satellite.

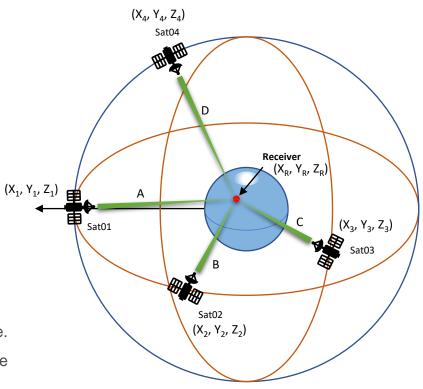
But the nature of global navigation satellite systems means that some errors or unknowns creep in which makes the calculated position less accurate than it could be.

Ginan is there to reduce those errors by creating corrections:

- · Calculating precise GNSS satellite orbit and clocks,
- · Calculating satellite and receiver biases,
- Calculating delays due to the lonosphere and Troposphere.

Ginan can create the corrections and apply them to determine precise positions.

This technique is called Precise Point Positioning (PPP).



If you know A, B, C and D and all the X, Ys and Zs then you can calculate  $X_{\rm R},\,Y_{\rm R}$  and  $Z_{\rm R}.$ 

## **Using Ginan**

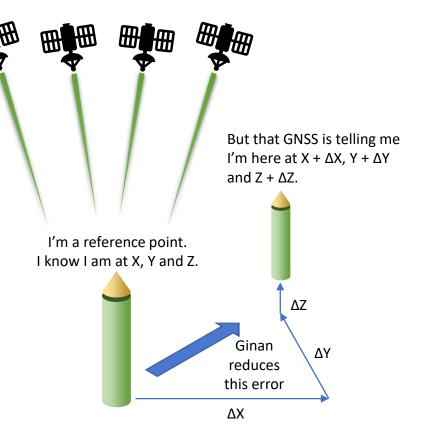
With access to the correction streams through a connection to Geoscience Australia's internet broadcaster (NTrip Caster), a compatible receiver can use those precise orbit and clocks, and biases to adjust the satellite ranging signals.

The lonospheric and Tropospheric models are used to remove atmospheric delays to the ranging signals.

In this way the ranging signals become a lot more precise and ultimately so does the final position.

A user will be able to:

- Download the Ginan software, run it to produce their own products and modify it for their own research and development projects.
- Download file products created by an operational version of Ginan run and maintained by Geoscience Australia.
- Connect to Ginan streams which provide position correction data in real-time.



#### Users and Use Cases

As an aid to teaching GNSS technology for space navigation and surveying courses

As a toolkit to help solve complex position, navigation and timing research challenges

Supply of Ginan as open source software and correction products and streams as a public service

> Work to maintain and improve Australia's geodetic datums

Geoscience Improve the performance of crustal movement and earthquake monitoring

On-selling correction products and streams with value-adding services

> Calculating precise positions for general surveying, mapping and spatial related purposes

Making the user platform part of systems to bring precise positioning to mobile consumer devices e.g. phones, tablets. (Android, iOS)

- Running the user platform as embedded software for autonomous vehicles (land, sea, air)
  - Precise orbit determination for LEO satellite fleets

Giving precise positioning to the Internet of Things (IoT) for new applications

An alternative source of positioning data to check the performance of SouthPAN

As part of a system to monitor the performance of GNSS signals over the South Pacific

Use products such as the ZTD file to improve weather forecasting and climate change monitoring

Governo

cademia

#### **Precise positioning enables ...**

Greater efficiency in the use of space e.g.: automated systems that allow close quarter "platooning" of vehicles giving roads greater capacity.

• Precise positioning allows distances between vehicles to be reduced while safety is maintained.

Enhanced management of resources e.g.: locating and identifying individual trees in plantations to keep specific growth records.

• Systems can optimise harvesting operations while revealing the productivity of coupes within the plantation.

Creation of new entertainment and infotainment opportunities e.g.: augmented reality scenes becoming available at specific sites.

• It has the potential to add a whole new level of granularity to games like Pokemon Go!

Opportunities for process improvements in the maintenance of assets e.g.: operations simulations using large scale, highly detailed digital twins.

• We make all the mistakes in our precise virtual world to get it right in the real world.

Improved understanding of the movement of the Earth's crust and gives insight into earthquakes, sea level changes and the atmosphere.

• Precise positioning increases the sensitivity in the recording of crustal movements.

### **Ginan Project**

Ginan is a software development project that relies on the outcomes of some innovative research by Geoscience Australia and FrontierSI personnel.

Core team of 10, mostly based at Geoscience Australia in Canberra.

It has small satellite projects of its own including research into lonospheric models and low Earth orbit (LEO) satellite orbit determination.

In July 2022 the project delivered its first official release (version 1.5.1) which is available now on GitHub.

Ginan produced RTCM SSR format correction streams for orbits and clocks are available now from the Geoscience website.

The full undifferenced, uncombined, ambiguity resolved, real-time processing engine will become available in 2023.

#### **Ginan Engagement**

The engagement process seeks to find the features that will make Ginan a compelling option for users. The Ginan team has had discussions with the following organisations:



© Commonwealth of Australia (Geoscience Australia) 2019

#### You know where you are with Ginan









**Phone:** +61 2 6249 9111

Web: www.ga.gov.au

Email: clientservices@ga.gov.au

Address: Cnr Jerrabomberra Avenue and Hindmarsh Drive, Symonston ACT 2609 Postal Address: GPO Box 378, Canberra ACT 2601